

AGENDA SUPPLEMENT (1)

Meeting: Melksham Area Board

Place: Melksham United Church, High Street, Melksham, Wiltshire, SN12 6JU

Date: Wednesday 6 November 2024

Time: 7.00 pm

The Agenda for the above meeting was published on 29 October 2024. Additional documents are now available and are attached to this Agenda Supplement.

Please direct any enquiries on this Agenda to Senior Democratic Services Officer - Ben Fielding of Democratic Services, County Hall, Bythesea Road, Trowbridge, direct line 01225 718224 or email benjamin.fielding@wiltshire.gov.uk

Press enquiries to Communications on direct lines (01225)713114/713115.

This Agenda and all the documents referred to within it are available on the Council's website at www.wiltshire.gov.uk

5 Partner and Community Updates (Pages 1 - 10)

DATE OF PUBLICATION: 1 NOVEMBER 2024

Board

6 November 2024

5

#FATAL5 education













Drink diving

In England, Wales, and Northern Ireland, the legal alcohol limit for driving is 80 mg of alcohol per 100 ml of blood or 35 µg per 100 ml of breath). In Scotland, the limit is lower at 50 mg of alcohol per 100 ml of blood(or 22 µg per 100 ml of breath). Factors such as weight, age, metabolism, and food intake affect how alcohol is processed, making it difficult to predict how much you can drink and stay under the limit. driving ability, and the safest choice is to avoid drinking entirely if you plan to drive.

There is no way to know have. Alcohol takes time to leave your system; common remedies like coffee or showers do not speed this up. You can still be over the limit the next day, risking your license if you drive. Alcohol impairs

There is no way to know how much you can drink and stay under the limit, since it can depend on your weight, age, No metabolism, the amount of food you've eaten and other factors.

It's impossible to get alcohol out of your system quickly, it always takes time. A shower, a cup of coffee or other ways of 'sobering up'

may make you feel better but won't remove the alcohol from your system.

If you've been out drinking, you may still be affected by alcohol the next day and could lose your licence if you drive and are still over the legal limit.

Alcohol affects everyone differently and any amount can impair your ability to drive. The only safe option is to avoid alcohol completely if you're driving as even 'just one drink' could put you over the limit. If you're driving, don't drink any alcohol at all.

CrimeStoppers. Speak up. Stay safe.

0800 555 111

100% anonymous. Always.



#FATAL5 education













Drug driving

It's an offence to drive with any of 17 controlled drugs above a specified level in your blood. This includes illegal and legally prescribed drugs.

The limit set for each drug is different, and for illegal drugs the limits set are extremely low. They aren't zero to rule out any accidental exposure (eg from passive smoking).

You should always check with your doctor or pharmacist if you're unsure about whether your prescription or over-the-counter medication will affect your ability to drive.

∇ Risks and physical effects

The biggest risk you take when driving under the influence of alcohol or drugs is the risk of causing a collision.

Driving under the influence of drink or drugs is extremely dangerous and can affect your driving in numerous ways, such as:

- ability to judge speed and distance
- reaction and coordination skills
- blurry or impaired vision
- drowsiness
- aggression
- erratic behaviour
- panic attacks and paranoia
- hallucinations
- nausea
- dizziness
- tremors

Alcohol and drugs can also create a false confidence which can lead to an increase in risk-taking behaviour, which puts your life and the lives of others in danger.

CrimeStoppers. Speak up. Stay safe.

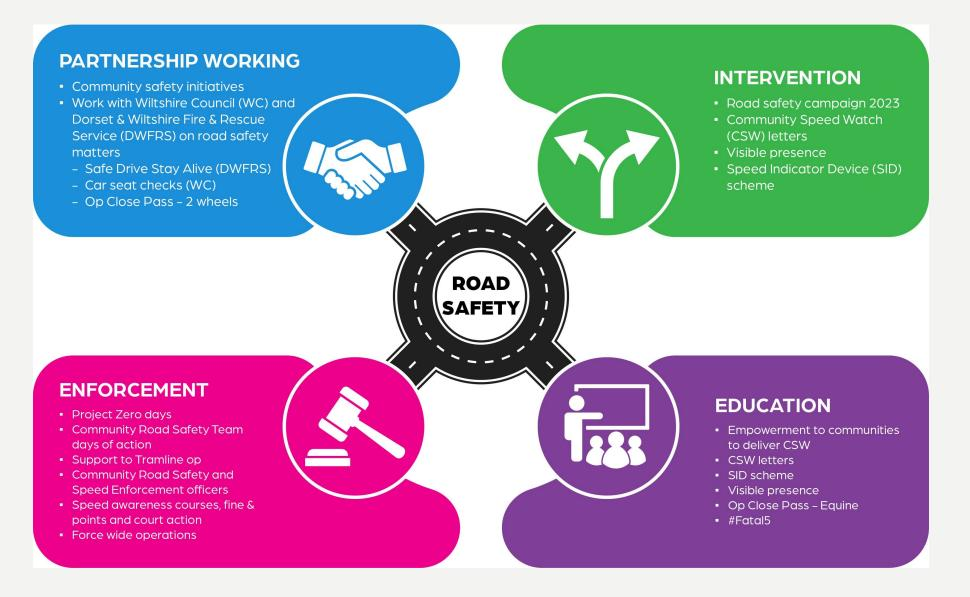
0800 555 111

100% anonymous. Always.





Community Road Safety Team; what we do

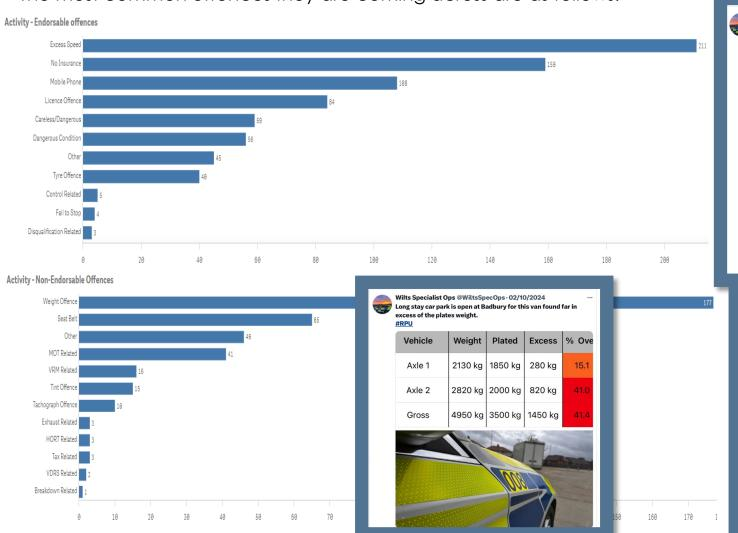



• Traffic surveys – Melksham since 2022 to July 2024 Wiltshire Council

Title	▼ Result	Survey start date 🛂	Speed limi	85th percentile	CPT	🔀 Area Board
Beanacre-Westlands Lane	No further action	15/04/2024	30	31.7	Trowbridge	Melksham
Berryfield - C395 Semington Road	No further action	07/12/2023	30	32.3	Trowbridge	Melksham
Great Hinton - Main Street	No further action	15/04/2024	30	22.6	Trowbridge	Melksham
Melksham - C400 Pathfinder Way	Speed education	11/09/2023	30	37.6	Trowbridge	Melksham
Melksham - Eastern Way	No further action	19/02/2024	40	43.6	Trowbridge	Melksham
Melksham - Eastern Way - WEST	No further action	15/04/2024	40	37.5	Trowbridge	Melksham
Melksham - Eastern Way EAST	No further action	15/04/2024	40	44.8	Trowbridge	Melksham
Melksham - Sandridge Common A3102	No further action	15/04/2024	40	43.7	Trowbridge	Melksham
Steeple Ashton - C19 Ashton Common	Speed education	15/05/2023	30	36.7	Trowbridge	Melksham
Steeple Ashton - C232 Sandpits Lane	No further action	07/12/2023	60	38.4	Trowbridge	Melksham
Steeple Ashton - Common Hill	Speed education	08/05/2022	30	37.89	Trowbridge	Melksham

Wider work recently

Our Roads Policing Unit (RPU) in the last quarter, covering **August to October** issued over **1344 tickets** to motorists, for numerous road related offences. The most common offences they are coming across are as follows:





Community Speed Enforcement Officers

CSEO's



• CSEO - Dashboard - 1 January 2023 to 22 October 2024

CSEO Activity Dashboard Outcomes are dependent on previous convictions and history						15,227.00 No. Speed av	wareness co	2,000.00 No. Fine & Points	197.00 No. Court		968 No. of Locations
Location	Year	Month	Speed awaren ess course	Fine & Points	Court	СРТ	Area Board	Activity by Area Board	1 28	648	Area Board Swindon
Swindon - Thamesdown Drive	2023	December	251.00	54.00	0.00	Swindon	Swindon	100 —		Southern WiltshireSouth West Wiltshire	
Swindon Queens Drive adjacent with Cambridge Close	2024	April	151.00	26.00	0.00	Swindon	Swindon	145 —		276	StonehengeMarlborough
Swindon Queens Drive adjacent with Cambridge Close	2024	August	151.00	39.00	2.00	Swindon	Swindon	165		224	RWBChippenham
Shaw and Whitley - A365 Folly Lane	2023	November	129.00	15.00	0.00	Trowbridge	Melksham	171 —	202	220	Pewsey
Swindon - Thamesdown Drive	2024	May	116.00	25.00	1.00	Swindon	Swindon	15	96 — 202		▼
Swindon Marlborough Road	2024	May	113.00	6.00	1.00	Swindon	Swindon	Activity by CPT		Outcomes	
Wilton - The Avenue	2024	May	112.00	30.00	9.00	Salisbury	South West Wi	Activity by CF1			
Swindon - Thamesdown Drive	2024	January	103.00	16.00	0.00	Swindon	Swindon		CPT		
Wilton - The Avenue	2023	August	102.00	31.00	4.00	Salisbury	South West Wi	227	Swindon	2K	
Swindon Marlborough Road	2024	June	99.00	12.00	0.00	Swindon	Swindon	239 237 650	DevizesAmesbury	(11.48%)	• Speed a
Harnham - Lime Kiln Way	2023	November	97.00	11.00	0.00	Salisbury	Salisbury	251	Salisbury		Fine & P
Cholderton - Church Lane	2023	March	95.00	4.00	1.00	Amesbury	South West Wi	359 — 50	RWB Warmins		• Court
Swindon - Thamesdown Drive	2024	March	94.00	23.00	0.00	Swindon	Swindon	466 — 497	• Chippen		15.23K (87.39%)
Swindon Oueens Drive Total	2024	June	91.00 15,227. 00	15.00 2,000.0 0	1.00 197.0 0	Swindon	Swindon		• Trowbrid		

CSEO Activity Dashboard 481.00 44.00 6.00 No. Court Outcomes are dependent on previous convictions and history No. Speed awareness co... No. Fine & Points 7 . Location Year Month Court CPT Area Board Activity by Area Board Speed Fine & Points awaren ess course Shaw and Whitley -2023 November 129.00 15.00 0.00 Trowbridge Melksham A365 Folly Lane Shaw & Whitley (Shaw 2023 January 40.00 2.00 1.00 Trowbridge Melksham Shaw and Whitley -2023 October 30.00 2.00 0.00 Trowbridge Melksham A365 Folly Lane Shaw and Whitley -2023 February 24.00 2.00 Trowbridge Melksham 2.00 Shaw Hill 2023 December Shaw and Whitley -22.00 3.00 1.00 Trowbridge Melksham A365 Folly Lane L 85 Westwood - New Inn 2023 December 21.00 0.00 Trowbridge Melksham 2.00 Shaw and Whitley 2023 February 17.00 2.00 0.00 Trowbridge Melksham (Shaw Hill) Activity by CPT Shaw and Whitley 2024 May 17.00 3.00 0.00 Trowbridge Melksham A365 Folly Lane Westwood - New Inn 2023 November 17.00 2.00 1.00 Trowbridge Melksham Shaw Hill - A365 2023 November 12.00 0.00 0.00 Trowbridge Melksham Between SHAW HILL/FOLLY LANE / Beltane Place **CPT** Beanacre - A350 Bus 2023 March 11.00 0.00 0.00 Trowbridge Melksham Trowbrid... Stop Chippen... Shaw and Whitley 2024 April 11.00 1.00 0.00 Trowbridge Melksham Shaw hill lamppost 38 2023 November Shaw and Whitley -10.00 2.00 0.00 Trowbridge Melksham School Corsham Road Shaw and Whitley 2024 March 10.00 1.00 0.00 Trowbridge Melksham

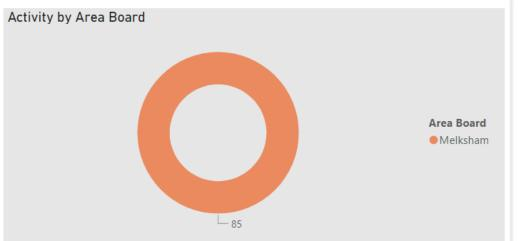
481.00

44.00

6.00

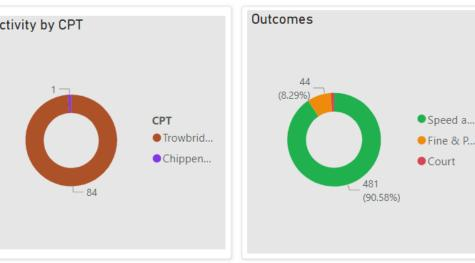
A365 Folly Lane

Total



34

No. of Locations



Your Force | Your Area | Follow us

For information on Road Safety in Wiltshire visit:

Road safety campaign | Wiltshire Police

Road Safety (wiltshire-pcc.gov.uk)



Melksham Town | Your Area | Wiltshire Police | Wiltshire Police | Melksham Rural South | Your Area | Wiltshire Police | Wiltshire Police



<u>Melksham Police | Facebook</u>



Wilts Specialist Ops (@WiltsSpecOps) / X (twitter.com)

Wiltshire Specials (@wiltspolicesc) / Twitter